# REPUBLIC OF RWANDA



MINISTRY RESOURCES B P: 898, Kigali Tel: +250 575813

Fax: +250 585755

E-mail: bulletin@meteorwanda.gov.rw

Website: www.meteorwanda.gov.rw



Climatological Bulletin N°15/2017:

**NATURAL** 

1st -31st May 2017

Issued on 2<sup>nd</sup> June 2017

# Highlights:

- o **The cumulative rainfall** for May 2017 was below Long Term Mean (LTM) over most parts of the country; however the central and south-eastern parts records showed above LTM.
- o Satellite derived soil moisture index shows a general decrease for the whole month of May 2017
- The rainfall during June 2017 is expected to remain generally dry but much of northern and western provinces may experience cloudy to very little rain conditions.

#### I. Introduction

Parts of the country especially the central (Gitega station) and south-east (Ngoma station) during May 2017 recorded rainfall which was slightly above the Long Term Mean (LTM); while elsewhere in the country recorded below LTM.

a) The table and histogram below indicates the rainfall recorded during May 2017 against its LTM:

#### Cumulative rainfall (in mm) recorded at different stations

	May_2	May_L
Station	017	TM
Kigali	97.2	100.1
Rusizi (Kamembe)	64.4	97.5
Rubavu (Gisenyi)	37.5	95.5
Ny amagabe (Gikongoro)	76.2	135.1
Ngoma (Kibungo)	144.2	115.7
Gicumbi (Byumba)	112.2	124.4
Bugarama	56.1	102.4
Musanze (Ruhengeri)	99.9	146.8
Gitega	86.2	63.7
Rubengera	67.9	115.9
Byimana	113.3	156.3
Kawangire	114.8	103.9
Ny agatare	57	89.5

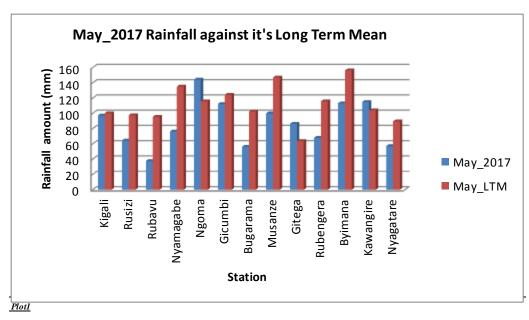
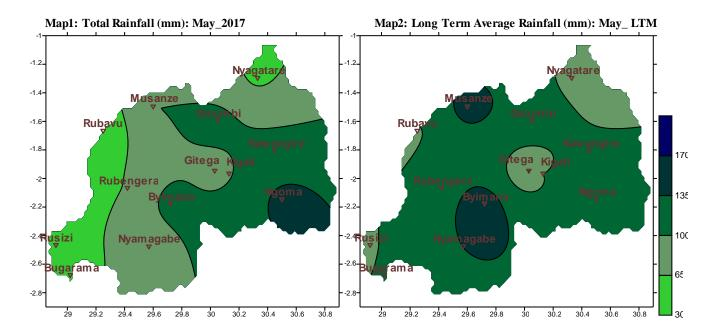
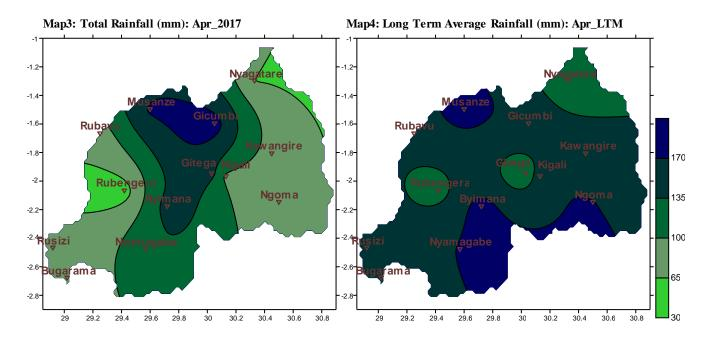


Table1

Rainfall analysis: The maps "Map 1 and 2" below show the cumulative rainfall recorded during May 2017 and its long term mean (LTM) of cumulative rainfall.
The maps "map 3 and 4" show the cumulative rainfall recorded during April 2017 and its LTM of cumulative rainfall.





#### II. Detailed observed rainfall during the May 2017

Cumulative rainfall for May\_2017 was slightly enhanced in the central towards southeastern; while elsewhere within the country the records show that rainfall observed were within the LTM range (see Map1 & 2; for the month of April\_2017 the cumulative rainfall was wet over most parts of the country especially eastern and western parts of the country (see Map3 & 4). Most of the stations across the country observed a suppressed rainfall during April\_2017 which was below the LTM for the same period. Localized stations in the central and Northern Province had slight enhanced rainfall.

#### a) Eastern Province

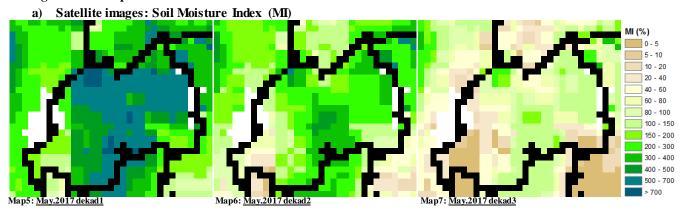
The records show rainfall amount that was below the LTM except at Ngoma station where the records were the highest within the country with 144.2mm of rainfall (see **Table1** and **Map1&2**)

Generally; for the rest of other provinces; all representing stations across the country showed a decreased rainfall which was below the LTM range (see **Table1** and **Map1&2**)

# b) Kigali City

All representing stations show a similar pattern which is the normal range of climatology (see **Table 1** and **Map 1 & 2**)

### III. Agricultural impact.



During May 2017 the satellite derived moisture index was reduced as a result of reduced widespread of rainfall across the country (see **Map 5,6&7**; the gradual decrease is a result of switching from rainy season to dry season)

The distribution of rains during June 2017 is expected to be widely decreased since it is a dry season however the northern and western parts of the country will experience cloudy with very little rain which is associated with local effects. Farmers are advised to put in place supplementary measures which will support their farming practices.

#### Rainfall forecast for June\_2017

During June 2017; we expect rain to be less in the north and west but will remain generally sunny and less cloudy elsewhere within the country: **Generally most parts of the country will experience cloudy to dry conditions**.

N.B: This forecast should be used in conjunction with the daily (24-hour), Three (3), Five (5) and Seven (7) days forecasts issued by the Rwanda Meteorology Agency (Meteo Rwanda)